

# guide to bus services

## Worcester **Country Buses**

The Priory, Great Malvern



### Welcome



Welcome to our new timetable for First country bus services operating from the City of Worcester. There is also a separate guide for our City bus services operating in Worcester.

We hope you will find this timetable handy and easy to use, the bus plays an important part in reducing traffic related congestion in Worcester, and we hope that you will find a bus service in this booklet that will take you where you want to go.

Many of our buses feature step free entrances with plenty of room for buggies, simply hail a bus from your local bus stop. We also have a fantastic range of money saving tickets, which offer a cost effective alternative to the car.

### **Fare Deals from First**

### Single fares

Great value single fares from £1.10 Adult and 70p child, depending on the length of journey.

Special £1.10 flat fare available in Malvern

### Unlimited travel in Worcester

FirstDay Worcester	£3.20
FirstWeek Worcester	£10

### Unlimited travel in Worcester & Malvern

FirstDay Worcester Plus	£4
FirstWeek Worcester Plus	£10.50
FirstMonth Worcester Plus	£37

### Unlimited travel across our Wyvern area

FirstDay Wyvern Adult £5 Child £3.50
Family £10 (up to 2 adults & 3 children)

FirstWeek Wyvern	£17
FirstMonth Wyvern	£60

FirstDay & FirstWeek can be bought on the bus, FirstMonth from the following ticket agents. Andrews News, Crowngate Bus Station Tourist Information Centre, The Guildhall.

The **FirstWeek** ticket is valid for 7 consecutive days from the date of issue. Services may be restricted or there may be no service at all on some routes on specified days during this period. Please check our timetable for full details.

### **Public Holidays**

A Sunday timetable is normally operated except Christmas Day, Boxing Day and New Years Day when there is no service. A Saturday timetable is normally operated on Good Friday.

# Get out & about this Summer by bus!



### Birmingham - service 144

Birmingham is the ideal destination for everyone. It offers a range of activities, catering for the needs of all visitors. It has excellent shopping facilities, not least the £500million Bullring development. The world's finest collection of Pre-Raphaelite Art can be found in Birmingham Museum and Art Gallery. Birmingham is 'Britain's canal city' - with over 32 miles of canals to explore.

Within easy walking distance there is a huge range of attractions to visit too including the National Sea Life Centre.

### **Droitwich Spa - service 144**

The town centre has many medieval churches and half-timbered buildings such as the Raven Hotel in St. Andrews Street which was built during the reign of Elizabeth I. The Heritage Centre in Victoria Square houses a museum which includes items from the Roman past, the history of salt and of more recent times its connection with radio broadcasting.

### Great Malvern - service 44 44A

Situated on the eastern slopes of the scenic Malvern Hills the town has become a health (mineral springs) and holiday resort. The priory church of Great Malvern dating from 1085 is a cathedral-sized wonder of English medieval architecture. Malvern's other medieval



jewel is the Abbey Gateway, the home to Malvern's Museum.



### Worcester - service 44 44A 144

An 11th-century cathedral city with a wealth of history. The cathedral in its riverside setting provides a backdrop to a city that contrasts the halftimbered 'Tudor House' in Friar Street. It is home to

world famous Royal Worcester Spode and the Dyson Perrins Museum of fine porcelain. Journey down the river on one of the pleasure cruisers or visit one of the many cafes and bistros for an excellent lunch.

### **Worcester Country Bus Services**

A4A Royal Hospital – Worcester – Barnards Green – The Malverns  44A Royal Hospital – Worcester – Belmont – The Malverns  44B Worcester – Barnards Green – The Malverns – British Camp  141 Droitwich Spa – Bromsgrove  144 Worcester – Droitwich Spa – Bromsgrove – Birmingham  294/295 Worcester – Stourport – Kidderminster  300 Worcester – Stourport - Bewdley - Kidderminster  302 Bewdley – Kidderminster – Worcester Six Form College  303 Worcester – Ombersley – Kidderminster  417 Worcester – Rushwick – Cradley – Ledbury  420 Worcester – Rushwick – Bromyard – Hereford  550/551 Worcester – Whittington – Pershore – Evesham  4557 Worcester – Whittington – Pershore	Service Number/Route	Page
Royal Hospital – Worcester – Barnards Green – The Malverns  44A Royal Hospital – Worcester – Belmont – The Malverns  44B Worcester – Barnards Green – The Malverns – British Camp  141 Droitwich Spa – Bromsgrove  144 Worcester – Droitwich Spa – Bromsgrove – Birmingham  294/295 Worcester – Stourport – Kidderminster  300 Worcester – Stourport - Bewdley - Kidderminster  302 Bewdley – Kidderminster – Worcester Six Form College  303 Worcester – Ombersley – Kidderminster  417 Worcester – Rushwick – Cradley – Ledbury  420 Worcester – Rushwick – Bromyard – Hereford  550/551 Worcester – Whittington – Pershore – Evesham  4557 Worcester – Whittington – Pershore	Worcester - Crowle -	5
Royal Hospital – Worcester – Belmont – The Malverns  44B  Worcester – Barnards Green – The Malverns – British Camp  141  Droitwich Spa – Bromsgrove  144  Worcester – Droitwich Spa – Bromsgrove – Birmingham  294/295  Worcester – Stourport – Kidderminster  300  Worcester – Stourport - Bewdley - Kidderminster  302  Bewdley – Kidderminster – Worcester Six Form College  303  Worcester – Ombersley – Kidderminster  417  Worcester – Rushwick – Cradley – Ledbury  420  Worcester – Rushwick – Bromyard – Hereford  550/551  Worcester – Whittington – Pershore - Evesham  45  557  Worcester – Whittington – Pershore  42  S23  Bromsgrove – Droitwich Spa –	Royal Hospital - Worcester -	7
Worcester – Barnards Green – The Malverns – British Camp  141 Droitwich Spa – Bromsgrove  244 Worcester – Droitwich Spa – Bromsgrove – Birmingham  2594/295 Worcester – Stourport – Kidderminster  300 Worcester – Stourport - Bewdley - Kidderminster  302 Bewdley – Kidderminster – Worcester Six Form College  303 Worcester – Ombersley – Kidderminster  417 Worcester – Rushwick – Cradley – Ledbury  420 Worcester – Rushwick – Bromyard – Hereford  550/551 Worcester – Whittington – Pershore – Evesham  557 Worcester – Whittington – Pershore  423 Bromsgrove – Droitwich Spa –		s 7
Droitwich Spa – Bromsgrove  144 Worcester – Droitwich Spa – Bromsgrove – Birmingham  294/295 Worcester – Stourport – Kidderminster  300 Worcester – Stourport - Bewdley - Kidderminster  302 Bewdley – Kidderminster - Worcester Six Form College  303 Worcester – Ombersley – Kidderminster  417 Worcester – Rushwick – Cradley – Ledbury  420 Worcester – Rushwick – Bromyard – Hereford  550/551 Worcester – Whittington – Pershore - Evesham  4557 Worcester – Whittington – Pershore  428  S23 Bromsgrove – Droitwich Spa –	Worcester - Barnards Green - The Malverns -	7
Worcester - Droitwich Spa - Bromsgrove - Birmingham 22  294/295 Worcester - Stourport - Kidderminster 30  Worcester - Stourport - Bewdley - Kidderminster 32  Bewdley - Kidderminster - Worcester Six Form College 33  Worcester - Ombersley - Kidderminster 34  417 Worcester - Rushwick - Cradley - Ledbury 36  Worcester - Rushwick - Bromyard - Hereford 36  550/551 Worcester - Whittington - Pershore - Evesham 45  557 Worcester - Whittington - Pershore - 45  S23 Bromsgrove - Droitwich Spa -		20
Worcester – Stourport – Kidderminster  300 Worcester – Stourport - Bewdley - Kidderminster  302 Bewdley – Kidderminster - Worcester Six Form College  303 Worcester – Ombersley – Kidderminster  417 Worcester – Rushwick – Cradley – Ledbury  420 Worcester – Rushwick – Bromyard – Hereford  550/551 Worcester – Whittington - Pershore - Evesham  557 Worcester – Whittington – Pershore  428 S23 Bromsgrove – Droitwich Spa –	Worcester - Droitwich Spa - Bromsgrove -	22
Worcester – Stourport - Bewdley - Kidderminster  302 Bewdley – Kidderminster - Worcester Six Form College  303 Worcester – Ombersley – Kidderminster  417 Worcester – Rushwick – Cradley – Ledbury  420 Worcester – Rushwick – Bromyard – Hereford  550/551 Worcester – Whittington - Pershore - Evesham  45  57 Worcester – Whittington – Pershore  42  S23 Bromsgrove – Droitwich Spa –		30
Bewdley - Kidderminster - Worcester Six Form College 33  303 Worcester - Ombersley - Kidderminster 34  417 Worcester - Rushwick - Cradley - Ledbury 36  420 Worcester - Rushwick - Bromyard - Hereford 36  550/551 Worcester - Whittington - Pershore - Evesham 47  557 Worcester - Whittington - Pershore 45  823 Bromsgrove - Droitwich Spa -		32
Worcester – Ombersley – Kidderminster  417 Worcester – Rushwick – Cradley – Ledbury  420 Worcester – Rushwick – Bromyard – Hereford  550/551 Worcester – Whittington – Pershore - Evesham  557 Worcester – Whittington – Pershore  428  S23 Bromsgrove – Droitwich Spa –	Bewdley - Kidderminster -	33
Worcester – Rushwick – Cradley – Ledbury  420 Worcester – Rushwick – Bromyard – Hereford  550/551 Worcester – Whittington - Pershore - Evesham  557 Worcester – Whittington – Pershore  42  523 Bromsgrove – Droitwich Spa –	The second secon	34
Worcester – Rushwick – Bromyard – Hereford 38 550/551 Worcester – Whittington - Pershore - Evesham 49 557 Worcester – Whittington – Pershore 49 S23 Bromsgrove – Droitwich Spa –	PROPERTY OF THE PROPERTY OF TH	38
Worcester – Whittington - Pershore - Evesham  557 Worcester – Whittington – Pershore  42  S23 Bromsgrove – Droitwich Spa –		38
Worcester – Whittington – Pershore  4:  S23  Bromsgrove – Droitwich Spa –		42
Bromsgrove - Droitwich Spa -	State of the state	42
	Bromsgrove - Droitwich Spa -	48

### Which bus goes where?

В
Barbourne 144
Barnards Green44/44B
Bewdley
Birmingham
Bradley Green37A
Bromsgrove
Bromyard420
Jonnya d
C
City Centre Bus Station37A, 44/44A/44B, 144, 294/295,
300, 303, 417, 420, 550, 551, 557
County Hall44/44A
Cradley417
Crowle
D
Droitwich Spa
Diotivicii opa
<u> </u>
Earls Common
Evesham
_
<u> </u>
Fernhill Heath144
G
Great Malvern
<u> </u>
Hallow294/295
Hartlebury300, 303
Henwick294/295, 300
Hereford420
K
Kidderminster294/295, 300, 303
THE STATE OF THE S
L adbum: 417
Ledbury
Lower Wick
Link Top44/44A

### Which bus goes where?

M
Malvern Link
Malvern Road44/44A/44B
0
Ombersley300, 303
P
Pershore550, 551, 557
Pound Bank44/44B
Powick44/44A/44B
R
Red Hill44/44A, 550, 551, 557
Royal Hospital44/44A
Rushwick417, 420
S
St Johns44/44B, 417, 420
Stourport294/295, 300
Tibberton37A
Tunnel Hill37A
The Harleys37A
The Lyppards37A
W
Waresley303
Warndon Villages37A
Whittington550, 551, 557
Worcester Six Form College302, S23

### Royal Hospital - Worcester - The Malverns

via County Hall, Red Hill, Powick, Malvern Link and Gt. Malvern

### Mondays to Fridays

Service Number	44	44	44	44	44A	44	44A	44	44A	44	44	44A	44A	44	44A	44	44A	44
Worcs. Royal Hospital, Main Ent.	_	_	_	_	_	_	_	_	-	0730	0730	_	_	0750	_	0820	0850	0908
County Hall	_	_	_	_	_	-	_	_	_	0735	0735	_	-	0755	_	0825	0855	0913
Red Hill, Traffic Island	_	_	_	_	_	_	_	_		0738	0738	_		0758	_	0828	0858	0916
Worcester, Bus Station arr	_	y. <del></del>	_	_	_	_	_	_		0747	0747	_	_	0815	_	0845	0910	0928
Worcester, Bus Station dep	0540	0620	0640	0655	0710	0720	0732	0738	0740	0750	0750	0758	0805	0820	_	0850	0915	0933
Lower Wick, Traffic Island	0546	0626	0646	0701	0716	0726	0739	0745	0747	0757	0758	0806	0812	0828	_	0858	0922	0940
Powick, Hospital Lane	0549	0629	0649	0705	0720	0730	0743	0749	0751	0801	0802	0810	0816	0832	_	0902	0926	0944
Malvern Link, Retail Park, Morrisons	_		_	0711	0727	0738	0751	0757	0759	0809	0810	0819	0823	0840	_	0910	0934	0951
Malvern Link, Co-op Store	0554	0634	0654	0714	0730	0741	0754	0800	0802	0812	0814	0823	0826	0845	0904	0915	0937	0954
Pound Bank, Moat Way	0559	0639	0659	0719	_	0746	_	0807		0819	0822 <b>A</b>	_		0852	_	0922	_	1001
Barnards Green, Clock Bus Shelter	0602	0642	0702	0723	_	0750	_	0811		0823	0837	_		0857	_	0927	_	1005
Malvern Link, Railway Station ₹	_	-	_	_	0732	_	0756	_	0804		_	0826	0828	_	0906	-	0939	_
Belmont, Dyson Perrins School	_	_	_	_	0737	_	0802	_	0809		-	0833	0833	_	0911	-	0944	_
Great Malvern, Railway Station ₹	0604	0644	0704	0725	_	0752	_	0814	-	0825	0840	_	-	0859	_	0929	_	1007
Great Malvern, Graham Road	0608	0648	0708	0730	_	0757	_	0820	_	0830	0846	_		0904	_	0934	-	1012
Link Top	0610	0650	0710	0735	0742	0802	0809	0824	0814	0834	-	0839	0839	0911	0916	0941	0949	1016
Great Malvern, Church Street	_	-	_	_	0747	_	0815		0820	m#T	_	0845	0845	_	0922	_	0957	_
					_							_						

### Royal Hospital - Worcester - The Malverns

via County Hall, Red Hill, Powick, Malvern Link and Gt. Malvern

### **Mondays to Fridays**

Service Number	44A	44		44A	44	44A	44		44A	44	44	44A	44A	44	44	44A	44	44A
Worcs. Royal Hospital, Main Ent.	0923	0938		53	08	23	38		1353	1408	1408	1423	1425	1443	1458	1513	1533	1553
County Hall	0928	0943		58	13	28	43		1358	1413	1413	1428	1430	1448	1503	1518	1538	1558
Red Hill, Traffic Island	0931	0946		01	16	31	46	46	1401	1416	1416	1431	1433	1451	1506	1521	1541	1601
Worcester, Bus Station arr	0943	0958		13	28	43	58		1413	1428	1428	1443	1445	1503	1518	1533	1553	1613
Worcester, Bus Station dep	0948	1003		18	33	48	03		1418	1433	1433	1448	1453	1508	1523	1538	1558	1618
Lower Wick, Traffic Island	0955	1010		25	40	55	10		1425	1440	1440	1455	1500	1515	1530	1546	1606	1626
Powick, Hospital Lane	0959	1014	then	29	44	59	14		1429	1444	1444	1459	1504	1519	1534	1550	1610	1630
Malvern Link, Retail Park, Morrisons	1006	1021	at these	36	51	06	21		1436	1451	1451	1506	1511	1526	1541	1557	1617	1637
Malvern Link, Co-op Store	1009	1024	mins	39	54	09	24	until	1439	1454	1454	1509	1514	1529	1544	1600	1621	1640
Pound Bank, Moat Way	_	1031	past	-	01	_	31		_	1501	1501 <b>B</b>	1	_	1536	1551	_	1628	
Barnards Green, Clock Bus Shelter	_	1035	each hour		05		35		_	1505	1515	141	_	1540	1555	_	1632	_
Malvern Link, Railway Station ₹	1011	_		41	_	11	_		1441	_	_	1511	1516	_	_	1603	_	1643
Belmont, Dyson Perrins School	1016	_		46	_	16	_		1446	_	_	1516	1523	-	_	1608	_	1648
Great Malvern, Railway Station <del>➤</del>	_	1037		_	07	_	37		-	1507	1517	-	_	1542	1557	_	1634	_
Great Malvern, Graham Road		1042			12	_	42		_	1512	1522	_	_	1546	1602	_	1639	_
Link Top	1021	1046		51	16	21	46	7	1451	1516	1526	1521	1530	1548	1611	1613	1646	1653
Great Malvern, Church Street	1027	_		57	_	27			1457			1527	1537	_	_	1620	-	1700

# Royal Hospital - Worcester - The Malverns via County Hall, Red Hill, Powick, Malvern Link and Gt. Malvern

### **Mondays to Fridays**

Service Numbe	r 44	44	44	44	44A	44	44A	44	44	44	44	44	44	44	
Worcs. Royal Hospital, Main Ent.	_	1607	1613	CDO	1625	1640	1655	1720	1745	1820	_	_	_	_	
County Hall	С	1612	1618	1620	1630	1645	1700	1725	1750	1825	_	_	-	_	
Red Hill, Traffic Island	1613	1615	1621	1623	1633	1648	1703	1728	1753	1828	_	-	_	-	
Worcester, Bus Station an	r 1630	1633	1633	1638	1648	1703	1718	1743	1805	1840	_	_	_	_	
Worcester, Bus Station de	o —	1638	1638	_	1653	1708	1723	1748	1810	1845	1945	2045	2145	2300	
Lower Wick, Traffic Island	_	1646	1646	-	1701	1716	1731	1756	1817	1851	1951	2051	2151	2306	
Powick, Hospital Lane		1650	1650	_	1705	1720	1735	1800	1821	1855	1955	2055	2155	2310	
Malvern Link, Retail Park, Morrisons		1657	1657	_	1713	1728	1743	1808	1829	1901	2001	2101	_	_	
Malvern Link, Co-op Store	_	1701	1701	_	1717	1732	1747	1812	1833	1903	2003	2103	2202	2317	
Pound Bank, Moat Way	_	1708	1708	_	_	1739	_	1819	1839	1909	2009	2109	2207	2322	
Barnards Green, Clock Bus Shelter	_	1712	1712	_	1	1743	_	1823	1843	1913	2013	2113	2211	2326	
Malvern Link, Railway Station ≥	_	_		_	1720	_	1750	_	11	_	_	_	_	_	
Belmont, Dyson Perrins School		_	_	_	1725	_	1755	_	_	_	_	_	_	-	
Great Malvern, Railway Station ₹	_	1714	1714	_	_	1745	_	1825	1845	1915	2015	2115	2213	2328	
Great Malvern, Graham Road	_	1719	1719	_	_	1750	_	1830	1850	1918	2018	2118	2216	2331	
Link Top		1726	1726	_	1732	1754	1802	1833	1853	1920	2020	2120	2218	2333	
Great Malvern, Church Street	_	_	-	_	1735	_	1805	_	_	_	-	_	_	_	
							_	_							

### Royal Hospital - Worcester - The Malverns

via County Hall, Red Hill, Powick, Malvern Link and Gt. Malvern

Saturday		100			
		717	177	9	W
	$\mathbf{u}$		-	٠.٠	

Service Number	44	44	44	44A	44	44A	44	44A	44	44A	44		44A	44	44A	44		44A
Worcs. Royal Hospital, Main Ent.	_	-	_	_	0806	_	0838	_	0908	_	0938		_	08	_	38		_
County Hall	_	_	_	.—	0811	_	0843	_	0913	_	0943		_	13	_	43		_
Red Hill, Traffic Island	_	_	_	_	0814	_	0846	_	0916	_	0946		-	16	_	46		_
Worcester, Bus Station arr	_	_	_	_	0824	_	0858	_	0928		0958		-	28	_	58		_
Worcester, Bus Station dep	0630	0725	0750	0810	0826	0845	0903	0918	0933	0948	1003		18	33	48	03		1518
Lower Wick, Traffic Island	0636	0731	0757	0817	0833	0852	0910	0925	0940	0955	1010		25	40	55	10		1525
Powick, Hospital Lane	0639	0734	0801	0821	0837	0856	0914	0929	0944	0959	1014	then	29	44	59	14		1529
Malvern Link, Retail Park, Morrisons		0741	8080	0828	0844	0903	0921	0936	0951	1006	1021	at these	36	51	06	21		1536
Malvern Link, Co-op Store	0644	0744	0811	0831	0847	0906	0924	0939	0954	1009	1024	mins	39	54	09	24	until	1539
Pound Bank, Moat Way	0649	0749	0817	_	0854	_	0931	-	1001	_	1031	past each	_	01	_	31		n
Barnards Green, Clock Bus Shelter	0652	0752	0821	_	0858	_	0935	_	1005	_	1035	hour	_	05	_	35		_
Malvern Link, Railway Station ₹	_	_	_	0833	_	0908	_	0941	_	1011	_		41	-	11	_		1541
Belmont, Dyson Perrins School	_	_	s—-	0838	_	0913	_	0946	_	1016	_		46	_	16	_		1546
Great Malvern, Railway Station ₹	0654	0754	0823	_	0900	_	0937	_	1007	_	1037		_	07	_	37		_
Great Malvern, Graham Road	0658	0758	0827	_	0905	_	0942	_	1012	_	1042		_	12	_	42		
Link Top	0700	0759	0830	0843	0909	0918	0946	0951	1016	1021	1046		51	16	21	46		1551
Great Malvern, Church Street	_	_	_	0847	_	0923	_	0957	_	1027	_		57	_	27	_		1557
Shell of the control of the state of the sta						_							_					_

# 44 Royal Hospital - Worcester - The Malverns via County Hall, Red Hill, Powick, Malvern Link and Gt. Malvern

# Saturdays

44		1		1	2300	2306	2310	1	2317	2322	2326			2328	2331	2333		
44	1	1	i		2145 23	2151 23	2155 23	ı	2202 23	2207 23	2211 23	ı	1	2213 23	2216 23	2218 23	ľ	
44 4		Ī	ı.		2045 21	2051 21	2055 21	2102 -	2104 22	2109 22	2113 22	1	i	2115 22	2118 22	2120 22	1	
44 4					1945 20													
	- 55	30 —	33 –	13 —	1845 19	1921	1855 1955	12 2001	94 2004	9 2009	3 2013	1	l	5 2015	8 2018	0 2020	1	
44	0 1825	5 1830	8 1833	0 1843	1	1 1851		2 1902	4 1904	9 1909	3 1913	1	1	5 1915	8 1918	0 1920	1	
44	1750	1755	1758	1810	1815	, 1821	1825	1832	1834	1839	1843	1	ı	1845	1848	1850	1	
44	1715	1720	1723	1735	1740	1747	1751	1758	1801	1808	1812	1	I	1814	1744 1817	1819	1	
44	1640	1645	1648	1700	1705	1712	1716	1723	1726	1733	1737	Ī	I	1739	1744	1746	1	
44A	1	1	1	ſ	1	1	I	1706	1709	1	1	1711	1716	1	1	1721	1727	•
44	1608	1613	1616	1628	1633	1640	1644	1651	1654	1701	1705	1	I	1707	1712	1716	1	•
44A	1	1	1	1	1618	1625	1629	1636	1639	1	1	1641	1646	1	1	1651	1657	•
44	1538	1543	1546	1558	1603	1610	1614	1621	1624	1631	1635	1	I	1637	1642	1646	I	•
44A	I	1	1	[	1548	1555	1559	1606	1609	Į	1	1611	1616	I	1	1621	1627	•
	1508	1513	1516	1528	1533	1540	1544	1551	1554	1601	1605	1	1	1607	1612	1616	1	-
Service Number 44	Worcs. Royal Hospital, Main Ent.	County Hall	Red Hill, Traffic Island	Worcester, Bus Station	Worcester, Bus Station dep	Lower Wick, Traffic Island	Powick, Hospital Lane	Malvern Link, Retail Park, Morrisons	Malvern Link, Co-op Store	Pound Bank, Moat Way	Barnards Green, Clock Bus Shelter	Malvern Link, Railway Station ₹	Belmont, Dyson Perrins School	Great Malvern, Railway Station ₹	Great Malvern, Graham Road	Link Top	Great Malvern, Church Street	For notes please see page 19

### 1

# 44 44B

### Worcester - The Malverns - British Camp

via Powick, Malvern Link and Gt. Malvern

### Summer Sundays and Public Holidays (Easter Sunday until last Sunday in October)

Service Number	44	44B	44B	44B		44B	44B	44
Worcester, Bus Station	0837	0912	1010	1110		1610	1707	1807
Lower Wick, Traffic Island	0844	0919	1017	1117		1617	1714	1814
Powick, Hospital Lane	0848	0923	1021	1121		1621	1718	1818
Malvern Link, Retail Park, Morrisons	_	_	1026	1126		1626	_	_
Malvern Link, Co-op Store	0854	0929	1029	1129	then	1629	1724	1824
Pound Bank, Moat Way	0900	0935	1035	1135	every	1635	1730	1830
Barnards Green, Clock Bus Shelter	0903	0939	1039	1139	60	1639	1733	1833
Great Malvern, Railway Station <del>≥</del>	0904	0940	1040	1140	00	1640	1734	1834
Great Malvern, Church Street	0908	0944	1044	1144	mins	1644	1738	1838
Great Malvern, Graham Road	0909	_	-	_	until	_	_	1839
Link Top	0911	_	_	_		_	_	1841
Malvern Wells, Upper Welland Turn	_	0951	1051	1151		1651	1745	_
British Camp, Malvern Hills Hotel	_	0955	1055	1155		1655	1749	_
Wyche Cutting	_	1001	1101	1201		1701	1755	_

### The Malverns - Worcester - Royal Hospital

via Gt. Malvern, Malvern Link, Powick, Red Hill and County Hall

### Mondays to Fridays

Service Number	44	44	44	44	44	44A	44A	44	44	44	44A	44	44	44A	44A	44	44A	44
Great Malvern, Graham Road	_		_			0733	0733		_	_	0759	_	_	0822	0832	_	0909	_
Link Top	0614	0654	0714	0721	0721	0735	0735	0744	_	0744	0802	0812	0817	0824	0834	0842	0911	0919
Great Malvern, Foley Arms	0615	0655	0715	0722	0722		_	0745	_	0745	-	0813	0818	_	_	0843	_	0920
Great Malvern, Church Street	0617	0657	0717	0724	0724		_	0747	_	0747	_	0815	0820		_	0845	_	0922
Belmont, Dyson Perrins School	_	_	_	_		0740	0740		_		0807	-	_	0832	0839	_	0916	0-
Malvern Link, Railway Station ₹		_	_	-	_	0743	0743		_		0811	_	1-1	0837	0843	_	0920	10-
Great Malvern, Railway Station <del>→</del>	_	_	_	-	_	HWI	_	0749	_	0749	_	0817	0822	_		0847	_	0924
Barnards Green, Shopping Parade	0621	0701	0721	0729	0729		_	0752	_	0752	_	0821 <b>D</b>	0826	1 <u> </u>	-	0851	_	0928
Pound Bank, Moat Way	0623	0703	0723	0731	0731		_	0754	_	0754	_	0828	0828	_	-	0853	.—	0930
Malvern Link, opp. Co-op Store	0628	0708	0728	0737	0737	0746	0746	0800	_	0802	0814	0836	0836	0840	0846	0900	0922	0937
Malvern Link, Retail Park, Morrisons	_	_	0733	0743	0743	0752	0752	0806		0809	0822	0843	0843	0848	0853	0909	0929	0944
Powick, Hospital Lane	0635	0715	0739	0750	0751	0759	0800	0813	_	0817	0830	0850	0850	0855	0900	0916	0936	0951
Lower Wick, Traffic Island	0639	0719	0744	0755	0757	0804	0806	0818	_	0822	0835	0855	0855	0901	0905	0921	0941	0956
Worcester, Bus Station arr	0645	0725	0754	0805	0810	0814	0820	0828	_	0835	0845	0905	0905	0915	0915	0931	0951	1006
Worcester, Bus Station dep	_	0730	0756	0812	0820	0822	0830	0835	0835	0840	0850	0910	0910	0921	0921	0936	0956	1011
Red Hill, Goodman Baylis	s	0738	0805	0823	0831	0833	0841	0846	0846	0851	0901	0921	0921	0932	0932	0947	1007	1022
County Hall	_	0740	0807	0825	0835	0835	0845	0848	0850	0855	0903	0923	0923	0934	0934	0949	1009	1024
Worcs. Royal Hospital, Main Ent.	_	0745	0813	0831	0845	0841	0855	0854	_	0905	0909	0929	0929	0940	0940	0955	1015	1030

### The Malverns - Worcester - Royal Hospital

via Gt. Malvern, Malvern Link, Powick, Red Hill and County Hall

### Mondays to Fridays

Service Number	er 44A	44	44A		44	44A	44	44A		44	44A	44	44	44A	44A	44A	44	44
Great Malvern, Graham Road	0939		1014		_	44	_	14		_	1444	2—2	-	_	1514	1524	-	-
Link Top	0941	0954	1016		24	46	54	16		1424	1446	1454	1454	_	1516	1526	1524	1534
Great Malvern, Foley Arms	_	0955	_		25	_	55	_		1425	_	1455	1455	_		_	1525	1535
Great Malvern, Church Street	_	0957	_		27	_	57	_		1427	_	1457	1457	_	_		1527	1537
Belmont, Dyson Perrins School	0946	_	1021		_	51	_	21		_	1451	_	_	1520	1521	1531	_	_
Malvern Link, Railway Station <del>→</del>	0950	_	1025		_	55	_	25		_	1455	_	_	1525	1525	1535	-	_
Great Malvern, Railway Station ₹	_	0959	_	then	29	_	59	_		1429	_	1459	1459	_	-	_	1529	1539
Barnards Green, Shopping Parade	_	1003	<del>-</del> -	at	33	_	03	_		1433	_	1503	1503 <b>E</b>	_		-	1533	1543
Pound Bank, Moat Way	_	1005	_	these mins	35	_	05	_	until	1435	_	1505	1518		-		1535	1545
Malvern Link, opp. Co-op Store	0952	1012	1027	past	42	57	12	27	unui	1442	1457	1512	1525	1528	1527	1537	1542	1552
Malvern Link, Retail Park, Morrisons	0959	1019	1034	each	49	04	19	34		1449	1504	1519	1532	1534	1534	1544	1549	1559
Powick, Hospital Lane	1006	1026	1041	hour	56	11	26	41		1456	1511	1526	1539	1541	1541	1551	1556	1606
Lower Wick, Traffic Island	1011	1031	1046		01	16	31	46		1501	1516	1531	1544	1546	1546	1556	1601	1611
Worcester, Bus Station a	r 1021	1041	1056		11	26	41	56		1511	1526	1541	1554	1556	1556	1606	1611	1622
Worcester, Bus Station de	0 1026	1046	1101		16	31	46	01		1516	1536	_	-	1600	1601	1612	1616	1626
Red Hill, Goodman Baylis	1037	1057	1112		27	42	57	12		1527	1547	-	_	1612	1612	1624	1627	1638
County Hall	1039	1059	1114		29	44	59	14		1529	1549		_	1614	1614	1626	1629	1640
Worcs. Royal Hospital, Main Ent.	1045	1105	1120		35	50	05	20		1535	1555		_	1620	1620	1632	1635	1647

# The Malverns - Worcester - Royal Hospital via Gt. Malvern, Malvern Link, Powick, Red Hill and County Hall

### Mondays to Fridays

Service Numb	er	44	44	44	44A	44	44A	44	44A	44	44A	44	44	44	44	44	44	44	44
Great Malvern, Graham Road		_	-	_	1609	_	1644	_	1724	-	1752	_	_	_	-	-	_	_	_
Link Top			1549	1549	1611	1617	1646	1657	1726	1732	1754	1802	1840	1900	1923	2023	2123	2220	2335
Great Malvern, Foley Arms		_	1550	1550	_	1618	_	1658	_	1733	_	1803	1841	1901	1924	2024	2124	2221	2336
Great Malvern, Church Street		_	1552	1552	_	1620	_	1700	_	1735	_	1805	1843	1903	1926	2026	2126	2223	2338
Belmont, Dyson Perrins School	II.	-	_	_	1616	_	1651	_	1731	_	1759	_	-	_	_	_	_	_	_
Malvern Link, Railway Station ₹		_	_	_	1620	_	1655	-	1735	_	1802	_	_	_	_	_	_	_	
Great Malvern, Railway Station ₹		-	1554	1554	_	1622	_	1702	_	1737		1807	1845	1905	1928	2028	2128	2225	2340
Barnards Green, Shopping Parade		_	1558	1558	_	1627	_	1707	_	1739	_	1809	1847	1907	1930	2030	2130	2227	2342
Pound Bank, Moat Way		-	1600	1600	_	1629	_	1709		1741	_	1811	1849	1909	1932	2032	2132	2229	2344
Malvern Link, opp. Co-op Store		-	1607	1607	1622	1637	1657	1717	1737	1749	1804	1818	1856	1916	1938	2038	2138	2235	2350
Malvern Link, Retail Park, Morrisons			1614	1614	1629	1644	1704	1724	1744	1756	1811	1824	1900	1920	1941	2041	2141	_	_
Powick, Hospital Lane		_	1621	1621	1636	1651	1711	1731	1751	1804	1818	1831	1906	1926	1947	2047	2147	2242	2357
Lower Wick, Traffic Island		_	1626	1626	1641	1656	1716	1736	1756	1809	1823	1835	1911	1931	1951	2051	2151	2246	0001
Worcester, Bus Station	arr	_	1636	1637	1653	1708	1728	1748	1806	1819	1833	1843	1920	1940	2000	2100	2200	2254	0008
Worcester, Bus Station de	ер	1633	_	1641	1658	1713	1733	1753	_	-	_	_	_	_	_	·—	_	_	_
Red Hill, Goodman Baylis		1644	_	1653	1709	1724	1744	1804	_	_	-	_	_	_	_	_	_	_	_
County Hall		1646	H-	1655	1711	1726	1746	1806	_	_	_	_	_	_	_	.—	_	_	_
Worcs. Royal Hospital, Main Ent.		1652		1702	1717	1732	1752	1812	_	_	1-1	_	_	_	_	-	_	_	_

# The Malverns - Worcester - Royal Hospital via Gt. Malvern, Malvern Link, Powick, Red Hill and County Hall

### Saturdays

Service Numb	er 4	44	44	44A	44	44A	44	44A	44	44A	44		44A	44	44A	44		44A	44
Great Malvern, Graham Road	-	_	_	0828		0907	_	0944	-	1014	-		44	_	14	_		1544	
Link Top	07	<b>701</b> 0	0801	0830	0844	0909	0920	0946	0954	1016	1024		46	54	16	24		1546	1554
Great Malvern, Foley Arms	07	<b>702</b> 0	802	_	0845	_	0921	_	0955	_	1025		_	55	_	25		_	1555
Great Malvern, Church Street	07	704 0	0804	_	0847	_	0923	_	0957	_	1027		_	57	-	27		-	1557
Belmont, Dyson Perrins School	-	_	_	0834	-	0914	_	0951	_	1021	_		51	_	21	_		1551	_
Malvern Link, Railway Station ₹	-	_	_	0838	1-	0918	_	0955	-	1025	-		55	_	25	_		1555	_
Great Malvern, Railway Station ₹	07	<b>706</b> 0	806	_	0849	_	0925	_	0959	/ <del></del> )	1029	then		59	_	29		_	1559
Barnards Green, Shopping Parade	07	<b>708</b> 0	808	_	0852	_	0929	_	1003	_	1033	at	_	03	_	33		_	1603
Pound Bank, Moat Way	07	<b>710</b> 0	810	_	0854	_	0931	_	1005	_	1035	these mins	_	05	_	35	until	_	1605
Malvern Link, opp. Co-op Store	07	715 0	815	0840	0900	0920	0938	0957	1012	1027	1042	past	57	12	27	42	unun	1557	1612
Malvern Link, Retail Park, Morrisons	07	<b>720</b> 0	820	0845	0905	0925	0943	1003	1019	1034	1049	each	04	19	34	49		1604	1619
Powick, Hospital Lane	07	<b>727</b> 0	827	0852	0912	0932	0950	1010	1026	1041	1056	hour	11	26	41	56		1611	1626
Lower Wick, Traffic Island	07	732 0	832	0857	0917	0937	0955	1015	1031	1046	1101		16	31	46	01		1616	1631
Worcester, Bus Station	arr 07	740 0	840	0905	0925	0945	1005	1025	1041	1056	1111		26	41	56	11		1626	1641
Worcester, Bus Station de	ep 07	745 0	845	_	0930	_	1010	_	1046	_	1116		_	46	_	16		_	1646
Red Hill, Goodman Baylis	07	755 0	855	_	0941	_	1021	_	1057	_	1127		_	57	_	27		-	1657
County Hall	07	<b>757</b> 0	857	_	0943	_	1023	_	1059	_	1129			59		29		×	1659
Worcs. Royal Hospital, Main Ent.	90	803 0	903	_	0949	_	1029	_	1105	_	1135		_	05	_	35		_	1705

Worcs, Royal Hospital, Main Ent.

# The Malverns - Worcester - Royal Hospital via Gt. Malvern. Malvern Link. Powick. Red Hill and County Hall

### **Saturdays** Service Number 44A Great Malvern, Graham Road Link Top Great Malvern, Foley Arms Great Malvern, Church Street Belmont, Dyson Perrins School Malvern Link, Railway Station ≥ Great Malvern, Railway Station ₹ Barnards Green, Shopping Parade Pound Bank, Moat Way Malvern Link, opp. Co-op Store Malvern Link, Retail Park, Morrisons Powick, Hospital Lane Lower Wick, Traffic Island Worcester, Bus Station arr Worcester, Bus Station dep Red Hill, Goodman Baylis County Hall

# 44 44B

### British Camp - The Malverns - Worcester

via Gt. Malvern, Malvern Link and Powick

### Summer Sundays and Public Holidays (Easter Sunday until last Sunday in October)

Service Number	44	44B	44B		44B	44B	44B	44
Malvern Wells, Upper Welland Turn	_	0951	1051		1551	1651	1745	
British Camp, Malvern Hills Hotel	_	0956	1056		1556	1656	1750	_
Wyche Cutting	_	1001	1101		1601	1701	1755	_
Link Top	0913	_	_		_	_	_	1843
Great Malvern, Foley Arms	0915	_	_	thon	_	_	_	1845
Great Malvern, Church Street	0916	1007	1107	then every	1607	1707	1801	1846
Great Malvern, Railway Station ₹	0918	1009	1109	60	1609	1709	1803	1848
Barnards Green, Shopping Parade	0921	1012	1112	00	1612	1712	1806	1851
Pound Bank, Moat Way	0924	1016	1116		1616	1716	1809	1854
Malvern Link, opp. Co-op Store	0929	1022	1122	until	1622	1722	1814	1859
Malvern Link, Retail Park, Morrisons	0932	1025	1125		1625	_	_	_
Powick, Hospital Lane	0937	1030	1130		1630	1728	1820	1905
Lower Wick, Traffic Island	0941	1034	1134		1634	1732	1824	1909
Worcester, Bus Station	0948	1041	1141		1641	1739	1831	1916

# The Malverns - Worcester - Royal Hospital via Gt. Malvern, Malvern Link, Powick, Red Hill and County Hall

### Notes for pages 7 to 18

CDO Operates only when required to carry peak loadings from Sixth Form College. Subject to withdrawal at periods of low demand

- A Operates via Chase High School at 0832
- B Operates via Chase High School at 1511
- C Starts from Worcester Sixth Form College at 1612
- D Operates via Chase High School at 0825
- E Operates via Chase High School at 1510
- This journey continues as a Service 44 to Barnards Green, Pound Bank and Malvern Link.
- This journey continues as a Service 44A to Belmont and Malvern Link.

GREEN shaded journeys run on School or College days only

YELLOW shaded journeys run School and College Holidays only

Additional Journey on Wednesdays when College is open - Service 44 - 1240 Worcester Sixth Form College to Worcester Bus Station



19

141

# Droitwich Spa – Bromsgrove

### **Mondays to Fridays**

Note		Sch	NSch				Note		NSch	Sch			
Service Number	141	141	141	141	141	141	Service Number	141	141	141	141	141	141
Droitwich Spa, Victoria Square	0650	0810	0810	_	1700	1830	Bromsgrove, Bus Station	0735	1540	1540	1625	1745	1905
Wychbold, St Richards Road	0659	0819	0819	1605	1709	1837	Aston Fields, Station Turn	0741	1546	_	1631	1751	1911
Stoke Works, Causeway Meadows	0702	0822	0822	1608	1712	1840	South Bromsgrove High School	_		1547	_	_	-
Stoke Works, John Corbett Unit	0704	0824	0824	1610	1714	1841	Aston Fields, Morrisons Store	0744	1550	1550	1635	1755	1914
Stoke Prior, Ryefield Road	0706	0826	0826	1613	1716	1843	Stoke Heath, Avoncroft Museum	0746	1552	1552	1637	1757	1916
Stoke Heath, Hanbury Turn Inn	0710	0830	0830	1617	1720	1847	Stoke Heath, Hanbury Turn Inn	0747	1553	1553	1638	1758	1917
Stoke Heath, Avoncroft Museum	0711	0831	0831	_	1721	1848	Stoke Prior, Ryefield Road	0749	1557	1557	1642	1802	1920
Aston Fields, Morrisons Store	0712	0832	0832	_	1722	1850	Stoke Works, Boat & Railway Inn	0752	1559	1559	1645	1805	1922
South Bromsgrove High School	_	0836	_	_	_	_	Stoke Works, Causeway Meadows	0753	1600	1600	1646	1806	1923
Aston Fields, Station Turn	0716	_	0836	_	1726	1853	Wychbold, St Richards Road	0756	1603	1603	1649	1809	1926
Bromsgrove, Bus Station	0723	0843	0843	1622	1733	1900	Droitwich Spa, Victoria Square	0805	_	_	1658	1818	1935

Note: NSch School Holidays only. Sch Schooldays only.

For other buses between Droitwich and Bromsgrove via The Stokes see County Council FlexiLink Service 940. For details telephone 08457 125436. Service 141 is operated under contract to Worcestershire County Council and FirstDay Bromsgrove & FirstWeek Bromsgrove tickets are not valid on this service.

# 417 420 Worcester – Ledbury/Hereford Summary Timetable - only journeys starting from Worcester are shown

Sat	urd	ays
		<b>-</b>

Service Number	417	420	420	417	420	417	420	417	420	417	420	420
Worcester, Bus Station	0840	0850	1030	1050	1210	1330	1410	1445	1610	1648	1745	1855
Rushwick, Claphill Lane	_	0900	1040		1220	_	1420	_	1620	_	1755	1903
Rushwick, Grange Lane End	0847	_	_	1057	_	1337	_	1452	_	1655	_	_
Cradley, Buryfields	0905	_	_	1115	_	1355	_	1510	_	1713	_	_
Ledbury, Market House	0928	1	_	1137	_	1-	-	1545	_	1735	-	_
Bromyard, Pump Street	_	0931	1111	_	1251	_	1451	_	1651	_	1826	1931
Hereford, Country Bus Station	_	1006	1146	_	1326	_	1526	_	1726	_	1901	2002

Sun	days		
BOC	BOC	вос	
420	420	420	
1045	1415	1815	
1051	1421	1821	
_	_	_	
_	_	_	
_	_	_	
1122	1452	1852	
1158	1528	1928	

Notes: BOC Journey operated by Bromyard Omnibus Company on behalf of Herefordshire Council. Tickets issued by First are accepted by Bromyard Omnibus Co on this service.



Ideal for the regular traveller! Buy from your driver.

Worcester Unlimited travel on all City

bus services FirstDay **FirstWeek** 

£3.20 £10.00

Worcester Plus All City bus services

and Malvern FirstDay

£4.00 FirstWeek.

£10.50

# 417 420 Hereford/Ledbury – Worcester Summary Timetable - only journeys terminating at Worcester are shown

### Mondays to Fridays

Note		•									
Service Number	417	420	420	417	420	417	420	417	420	417	420
Hereford, Country Bus Station	_	0656	0900	_	1040	_	1240	_	1440	_	1615
Bromyard, Pump Street	_	0732	0936	_	1116	_	1316	_	1516	_	1656
Ledbury, opp Market House	_	_	_	0940	_	1150	_	-	_	1555	-
Cradley, Buryfields	0751	_		1001	_	1212	10	1355	9	1616	_
Rushwick, Grange Lane End	0807	_	_	1017	_	1228	() <del></del>	1411	-	1628	_
Rushwick, Claphill Lane	_	_	1005	_	1145	_	1345	_	1545	_	1725
Worcester, Bus Station	0825	0826	1017	1029	1157	1240	1357	1423	1557	1640	1737

Notes: ▼ Journey runs via Bromyard Road direct.



# 417 420 Hereford/Ledbury – Worcester Summary Timetable - only journeys terminating at Worcester are shown

Saturdays				Park.		100				<b>Figure</b>			
Note													
Service Number	420	417	420	420	417	420	417	420	417	420	417	420	420
Hereford, Country Bus Station	0705	_	1	0900	_	1040	-	1240	_	1440	_	1615	1740
Bromyard, Pump Street	0736	_	_	0936	_	1116	_	1316	_	1516	_	1651	1815
Ledbury, opp Market House	_	_	-	-	0940	_	1150	-	_	_	1555	_	_
Cradley, Buryfields	_	0804	-	_	1015		1212	0	1355	1	1616	_	_
Rushwick, Grange Lane End	-	0820	_		1031		1228		1411	-	1628	_	_
Rushwick, Claphill Lane	0805	_	0905	1005	_	1145	_	1345	_	1545	_	1720	1843
Worcester, Bus Station	0817	0830	0917	1017	1043	1157	1240	1357	1423	1557	1640	1732	1853

Sun	days		
BOC	BOC	вос	
420	420	420	
0912*	1232*	1617*	
0948	1308	1653	
_	_	_	
_	_	_	
_	_	_	
1019	1339	1724	
1029	1349	1734	

Notes: \* Time at Merton Hotel, Commercial Road opposite the Bus Station.

B0C Journey operated by Bromyard Omnibus Company on behalf of Herefordshire Council.

Tickets issued by First are accepted by Bromyard Omnibus Co on this service.

# Great Fare deals from First!

Ideal for the regular traveller! Buy from your driver.

### Worcester Unlimited travel on all City

bus services FirstDay FirstWeek

£3.20 £10.00 WorcesterPlus All City bus services

and Malvern
FirstDay
FirstWeek

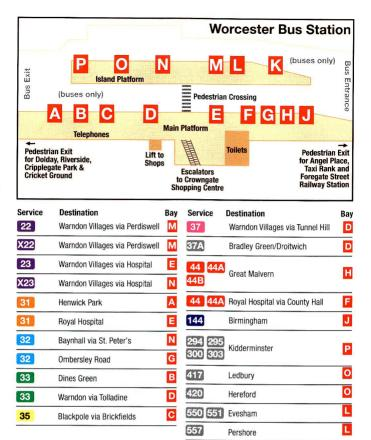
£4.00 £10.50

# 550 551 557

### Worcester – Evesham

via Drakes Broughton, Pershore and Charlton

Mondays to Fridays										3								
Note		SD	NSD	CD	NCD											CD		
Service Number	551	557	557	550	550	551	551		550	551		551	550	551	551	550	551	551
Worcester, Bus Station	0730	0755	0805	0830	0835	0915	1005		35	05		1305	1330	1355	1500	1615	1630	1720
Red Hill, Top	0738	0805	0813	0840	0845	0925	1015		45	15		1315	1340	1405	1510	1625	1640	1730
Whittington, Bus Lay-by	0739	0806	0814	0841	0846	0926	1016		46	16		1316	1341	1406	1511	1626	1641	1731
Stoulton, Bird in Hand Inn	0745	0813	0821	0848	0853	0933	1023		53	23		1323	1348	1413	1518	1633	1648	1738
Drakes Broughton, Shrubbery Rd	0750	0818	0826	_	_	0938	1028		_	28		1328	-	1418	1523	_	1653	1743
Drakes Broughton, Bus Shelter	0753	_	_	0852	0857	0941	1031	Alexan	57	31		1331	1352	1421	1526	1637	1656	1746
Pershore, Broad Street, Coach House	0805	0837	0837	0858 <b>h</b>	0906	0950	1040	then at	06	40		1340	1401	1430	1535	1645	1705	1755
Pershore, Railway Station ₹	0810	(0831)	(0832)	_	_	0955	1045	these	_	45		1345		1435	1540	1650	1710	1800
Pinvin, Cross Roads	0811	(0827)	(0831)	-	_	0956	1046	mins	-	46	until	1346		1436	1541	1651	1711	1801
Wyre Piddle, Anchor Inn	0815	_	_	_	_	1000	1050	past	11	50		1350	_	1440	1545	_	1715	1805
Fladbury, School	0822	_	_	_	_	1007	1057	each hour	_	57		1357	_	1447	1552	_	1722	1812
Wick Turn	-	1-1	-	0905	0912	_	—	noui	12	_		_	1407	1—1	_	_	_	_
Cropthorne, Green	0825	_	_	0916	0921	1010	1100		21	00		1400	1416	1450	1555	_	1725	1815
Charlton, The Strand	0827	_	_	0918	0923	1012	1102		23	02		1402	1418	1452	1557	_	1727	1817
Hampton, Pershore Road	0834	_	_	0924	0929	1018	1108		29	08		1408	1424	1458	1603	_	1733	1823
Avonside Hospital	_	-	_	0926	0931	1020	1110		31	10		1410	1426	1500	_	_	1735	1825
Evesham, Bus Station	0840 <b>c</b>	-	_	0930	0935	1024	1114		35	14		1414	1430	1504	1608	_	1739	1829



Information correct at time of print, however the departure stands in the bus station may change during the lifetime of this booklet



### timetable enquiries

### Traveline 0871 200 22 33

For bus timetable information (Calls from landlines cost 10p per minute plus network extras)

### www.traveline.info

For general travel information nationwide

### customer services

### 0800 587 7381

For general enquiries and information on bus fares, tickets and current travel offers. Monday to Friday, 0900 to 1600

### lost property

(01905) 24421

For lost property enquiries

### National Rail enquiries

08457 48 49 50

For rail timetable and fares information

hnw.firstgroup.com

### your comments

If you have any suggestions or comments about our bus services, please write to:


Customer Services First PO Box 8324 Leicester LE41 98F





# guide to bus services

# Worcester City Buses



Including timetables for services X22/22, X23/23, 31, 32, 33, 35, 37 and 44/44A/44B

### Welcome



Welcome to our new timetable for First bus services operating in the City of Worcester. There is also a separate timetable booklet for our Country bus services operating from Worcester.

We hope you will find this timetable handy and easy to use. The bus plays an important part in reducing traffic related congestion in Worcester, and we hope that you will find a bus service in this booklet that will take you where you want to go.

Many of our buses feature step free entrances with plenty of room for buggies, simply hail a bus from your local bus stop. We also have a fantastic range of money saving tickets, which offer a cost effective alternative to the car.

### Fare Deals from First

### Single fares

Adult £1.10 or £1.70 dependent on length of journey. Child 70p or £1.30 dependent on length of journey.

Special £1.10 flat fare available in Malvern

### Unlimited travel in Worcester

FirstDay Worcester	£3.20
FirstWeek Worcester	£10

### Unlimited travel in Worcester & Malvern

FirstDay Worcester Plus	£4
FirstWeek Worcester Plus	£10.50
FirstMonth Worcester Plus	£37

### Unlimited travel across our Wyvern area

FirstDay Wyvern Adult £5 Child £3.50
Family £10 (up to 2 adults & 3 children)

FirstWeek Wyvern £17
FirstMonth Wyvern £60

FirstDay & FirstWeek can be bought on the bus, FirstMonth from the following ticket agents.

Andrews News, Crowngate Bus Station
Tourist Information Centre, The Guildhall.

The **FirstWeek** ticket is valid for 7 consecutive days from the date of issue. Services may be restricted or there may be no service at all on some routes on specified days during this period. Please check our timetable for full details.

### Public Holidays

A Sunday timetable is normally operated except Christmas Day, Boxing Day and New Years Day when there is no service. A Saturday timetable is normally operated on Good Friday.

# Royal Hospital - Worcester - The Malverns via County Hall, Red Hill, Powick, Malvern Link and Gt. Malvern

### Mondays to Fridays

Service Number	44	44	44	44	44A	44	44A	44	44A	44	44	44A	44A	44	44A	44	44A	44
Worcs. Royal Hospital, Main Ent.	_	_	_	_	_	2000	_	_	_	0730	0730	_	-	0750	_	0820	0850	0908
County Hall	_	_	_	_	_			_	-	0735	0735	_	_	0755	_	0825	0855	0913
Red Hill, Traffic Island	_	_	_	_	_	_	_	_		0738	0738	_	_	0758		0828	0858	0916
Worcester, Bus Station arr	_	_	_	_	1		_	_	_	0747	0747	_	_	0815	_	0845	0910	0928
Worcester, Bus Station dep	0540	0620	0640	0655	0710	0720	0732	0738	0740	0750	0750	0758	0805	0820	_	0850	0915	0933
Lower Wick, Traffic Island	0546	0626	0646	0701	0716	0726	0739	0745	0747	0757	0758	0806	0812	0828	_	0858	0922	0940
Powick, Hospital Lane	0549	0629	0649	0705	0720	0730	0743	0749	0751	0801	0802	0810	0816	0832	_	0902	0926	0944
Malvern Link, Retail Park, Morrisons	_	_	_	0711	0727	0738	0751	0757	0759	0809	0810	0819	0823	0840	_	0910	0934	0951
Malvern Link, Co-op Store	0554	0634	0654	0714	0730	0741	0754	0800	0802	0812	0814	0823	0826	0845	0904	0915	0937	0954
Pound Bank, Moat Way	0559	0639	0659	0719	17	0746	_	0807	_	0819	0822A	_		0852	_	0922	_	1001
Barnards Green, Clock Bus Shelter	0602	0642	0702	0723	_	0750	_	0811	_	0823	0837	_	_	0857	-	0927	_	1005
Malvern Link, Railway Station ₹	_	_	_	_	0732	_	0756	_	0804	_	_	0826	0828		0906	_	0939	_
Belmont, Dyson Perrins School	_	_	_	_	0737	_	0802		0809	-	_	0833	0833	_	0911	_	0944	_
Great Malvern, Railway Station ₹	0604	0644	0704	0725	_	0752	_	0814		0825	0840	_		0859	1	0929	_	1007
Great Malvern, Graham Road	0608	0648	0708	0730	_	0757	_	0820		0830	0846	_	_	0904	_	0934	_	1012
Link Top	0610	0650	0710	0735	0742	0802	0809	0824	0814	0834	_	0839	0839	0911	0916	0941	0949	1016
Great Malvern, Church Street	_	_	.—	_	0747	_	0815	_	0820		_	0845	0845	_	0922	_	0957	_
					_								_					

# Royal Hospital - Worcester - The Malverns via County Hall, Red Hill, Powick, Malvern Link and Gt. Malvern

### Mondays to Fridays

Service Number	44A	44		44A	44	44A	44		44A	44	44	44A	44A	44	44	44A	44	44A
Worcs. Royal Hospital, Main Ent.	0923	0938		53	80	23	38		1353	1408	1408	1423	1425	1443	1458	1513	1533	1553
County Hall	0928	0943		58	13	28	43		1358	1413	1413	1428	1430	1448	1503	1518	1538	1558
Red Hill, Traffic Island	0931	0946		01	16	31	46		1401	1416	1416	1431	1433	1451	1506	1521	1541	1601
Worcester, Bus Station arr	0943	0958		13	28	43	58		1413	1428	1428	1443	1445	1503	1518	1533	1553	1613
Worcester, Bus Station dep	0948	1003		18	33	48	03		1418	1433	1433	1448	1453	1508	1523	1538	1558	1618
Lower Wick, Traffic Island	0955	1010		25	40	55	10		1425	1440	1440	1455	1500	1515	1530	1546	1606	1626
Powick, Hospital Lane	0959	1014	then	29	44	59	14		1429	1444	1444	1459	1504	1519	1534	1550	1610	1630
Malvern Link, Retail Park, Morrisons	1006	1021	these	36	51	06	21		1436	1451	1451	1506	1511	1526	1541	1557	1617	1637
Malvern Link, Co-op Store	1009	1024	mins	39	54	09	24	until	1439	1454	1454	1509	1514	1529	1544	1600	1621	1640
Pound Bank, Moat Way	_	1031	past each	_	01	1	31		_	1501	1501 <b>B</b>	_	_	1536	1551	_	1628	_
Barnards Green, Clock Bus Shelter	_	1035	hour	_	05	_	35		_	1505	1515	_	_	1540	1555	-	1632	_
Malvern Link, Railway Station ₹	1011	_		41	_	11	_		1441	n=u	_	1511	1516	_	_	1603	_	1643
Belmont, Dyson Perrins School	1016	_		46	_	16	_		1446		_	1516	1523	_	_	1608	_	1648
Great Malvern, Railway Station ₹	_	1037		_	07	_	37		_	1507	1517	1 41	_	1542	1557	_	1634	_
Great Malvern, Graham Road	_	1042		_	12	_	42		_	1512	1522	_	_	1546	1602	_	1639	_
Link Top	1021	1046		51	16	21	46		1451	1516	1526	1521	1530	1548	1611	1613	1646	1653
Great Malvern, Church Street	1027	<del></del> -		57	_	27	_		1457	-	_	1527	1537	_	_	1620	_	1700
For notes please see page 50	•			•		•			•			•	•			•		•

# Royal Hospital - Worcester - The Malverns via County Hall, Red Hill, Powick, Malvern Link and Gt. Malvern

### **Mondays to Fridays**

Service Number	er <b>44</b>	44	44	44	44A	44	44A	44	44	44	44	44	44	44		
Worcs. Royal Hospital, Main Ent.	_	1607	1613	CDO	1625	1640	1655	1720	1745	1820	_	_	_	_		
County Hall	C	1612	1618	1620	1630	1645	1700	1725	1750	1825	_	_	_	_		
Red Hill, Traffic Island	1613	1615	1621	1623	1633	1648	1703	1728	1753	1828	_	_	_	_		
Worcester, Bus Station a	rr 1630	1633	1633	1638	1648	1703	1718	1743	1805	1840	_	_	_	_		
Worcester, Bus Station de	p —	1638	1638	_	1653	1708	1723	1748	1810	1845	1945	2045	2145	2300		
Lower Wick, Traffic Island	_	1646	1646	_	1701	1716	1731	1756	1817	1851	1951	2051	2151	2306		
Powick, Hospital Lane	_	1650	1650	_	1705	1720	1735	1800	1821	1855	1955	2055	2155	2310		
Malvern Link, Retail Park, Morrisons		1657	1657	_	1713	1728	1743	1808	1829	1901	2001	2101	_	_		
Malvern Link, Co-op Store	_	1701	1701	_	1717	1732	1747	1812	1833	1903	2003	2103	2202	2317		
Pound Bank, Moat Way	-	1708	1708	_	_	1739	_	1819	1839	1909	2009	2109	2207	2322		
Barnards Green, Clock Bus Shelter	_	1712	1712	_	_	1743	_	1823	1843	1913	2013	2113	2211	2326		
Malvern Link, Railway Station ₹	_	_	(n=11)	_	1720	_	1750	_	_	_	_	_	_	_		
Belmont, Dyson Perrins School	_	_			1725	_	1755	_	_	_	_	_	-	_		
Great Malvern, Railway Station ₹	_	1714	1714	_	_	1745	_	1825	1845	1915	2015	2115	2213	2328		
Great Malvern, Graham Road	_	1719	1719	_	_	1750	_	1830	1850	1918	2018	2118	2216	2331		
Link Top	_	1726	1726	_	1732	1754	1802	1833	1853	1920	2020	2120	2218	2333		
Great Malvern, Church Street		_	-	_	1735	1-1	1805	_	_	_	_	_	_			
							1000									

# Royal Hospital - Worcester - The Malverns via County Hall, Red Hill, Powick, Malvern Link and Gt. Malvern

### **Saturdays**

Service Number	44	44	44	44A	44	44A	44	44A	44	44A	44		44A	44	44A	44		44A
Worcs. Royal Hospital, Main Ent.	_	_	_	_	0806	_	0838	_	0908		0938		_	08	_	38	77	_
County Hall	_	_		-	0811		0843	_	0913	_	0943		_	13	_	43		_
Red Hill, Traffic Island	_	_	_	_	0814	_	0846	_	0916	0	0946		_	16	-	46		_
Worcester, Bus Station and		_	_	_	0824	_	0858	_	0928	_	0958		_	28		58		_
Worcester, Bus Station dep	0630	0725	0750	0810	0826	0845	0903	0918	0933	0948	1003		18	33	48	03		1518
Lower Wick, Traffic Island	0636	0731	0757	0817	0833	0852	0910	0925	0940	0955	1010		25	40	55	10		1525
Powick, Hospital Lane	0639	0734	0801	0821	0837	0856	0914	0929	0944	0959	1014	then	29	44	59	14		1529
Malvern Link, Retail Park, Morrisons	_	0741	8080	0828	0844	0903	0921	0936	0951	1006	1021	at these	36	51	06	21		1536
Malvern Link, Co-op Store	0644	0744	0811	0831	0847	0906	0924	0939	0954	1009	1024	mins	39	54	09	24	until	1539
Pound Bank, Moat Way	0649	0749	0817	·	0854	_	0931	_	1001	-	1031	past each	-	01	_	31		_
Barnards Green, Clock Bus Shelter	0652	0752	0821	10	0858	-	0935	_	1005		1035	hour	_	05	_	35		
Malvern Link, Railway Station ₹	_	_	_	0833	_	0908	_	0941	_	1011	_		41	_	11	_		1541
Belmont, Dyson Perrins School	_	_	_	0838	_	0913	_	0946	_	1016	_		46	_	16	_		1546
Great Malvern, Railway Station ₹	0654	0754	0823	_	0900	_	0937	_	1007	-	1037		_	07	_	37		_
Great Malvern, Graham Road	0658	0758	0827	_	0905	_	0942	_	1012	_	1042		_	12	_	42		_
Link Top	0700	0759	0830	0843	0909	0918	0946	0951	1016	1021	1046		51	16	21	46		1551
Great Malvern, Church Street	_	_	_	0847	_	0923	_	0957	_	1027	_		57	_	27	_		1557
For notes please see page 50				•		•		•		•			•		•			•

Great Malvern, Railway Station ₹

Great Malvern, Graham Road

Great Malvern, Church Street

Link Top

### Royal Hospital - Worcester - The Malverns via County Hall, Red Hill, Powick, Malvern Link and Gt. Malvern

### **Saturdays** Service Number 44A 44A 44A Worcs, Royal Hospital, Main Ent. County Hall Red Hill. Traffic Island Worcester, Bus Station \_ Worcester, Bus Station dep Lower Wick, Traffic Island Powick, Hospital Lane Malvern Link Retail Park Morrisons Malvern Link, Co-op Store Pound Bank, Moat Way Barnards Green, Clock Bus Shelter \_ Malvern Link, Railway Station ≥ Belmont, Dyson Perrins School

For notes please see page 50

# 44 44B

### Worcester - The Malverns - British Camp

via Powick, Malvern Link, Gt. Malvern and Malvern Wells

### Summer Sundays and Public Holidays (Easter Sunday until last Sunday in October)

Service Number	44	44B	44B	44B		44B	44B	44
Worcester, Bus Station	0837	0912	1010	1110	-	1610	1707	1807
Lower Wick, Traffic Island	0844	0919	1017	1117		1617	1714	1814
Powick, Hospital Lane	0848	0923	1021	1121		1621	1718	1818
Malvern Link, Retail Park, Morrisons	_	_	1026	1126		1626	_	_
Malvern Link, Co-op Store	0854	0929	1029	1129	then	1629	1724	1824
Pound Bank, Moat Way	0900	0935	1035	1135	every	1635	1730	1830
Barnards Green, Clock Bus Shelter	0903	0939	1039	1139	60	1639	1733	1833
Great Malvern, Railway Station ₹	0904	0940	1040	1140		1640	1734	1834
Great Malvern, Church Street	0908	0944	1044	1144	mins	1644	1738	1838
Great Malvern, Graham Road	0909	_	_	_	until	_	_	1839
Link Top	0911	_	_	_		_	_	1841
Malvern Wells, Upper Welland Turn	-	0951	1051	1151		1651	1745	_
British Camp, Malvern Hills Hotel	_	0955	1055	1155		1655	1749	_
Wyche Cutting	_	1001	1101	1201		1701	1755	_

43

# The Malverns - Worcester - Royal Hospital via Gt. Malvern, Malvern Link, Powick, Red Hill and County Hall

### **Mondays to Fridays**

Service Number	44	44	44	44	44	44A	44A	44	44	44	44A	44	44	44A	44A	44	44A	44
Great Malvern, Graham Road	_		_		_	0733	0733	_	-	_	0759	_	_	0822	0832	_	0909	_
Link Top	0614	0654	0714	0721	0721	0735	0735	0744	_	0744	0802	0812	0817	0824	0834	0842	0911	0919
Great Malvern, Foley Arms	0615	0655	0715	0722	0722		_	0745	_	0745	_	0813	0818	-	_	0843	_	0920
Great Malvern, Church Street	0617	0657	0717	0724	0724	_	_	0747	_	0747	_	0815	0820	-	_	0845	_	0922
Belmont, Dyson Perrins School	_	_	_	-	_	0740	0740		_	_	0807	_	_	0832	0839	-	0916	_
Malvern Link, Railway Station ₹	_	_	_	_	_	0743	0743	_	_	_	0811	_	_	0837	0843	_	0920	_
Great Malvern, Railway Station ₹	-	_	_		_		_	0749	s	0749	_	0817	0822	_		0847	_	0924
Barnards Green, Shopping Parade	0621	0701	0721	0729	0729		_	0752	_	0752	_	0821 <b>D</b>	0826	_	-	0851	_	0928
Pound Bank, Moat Way	0623	0703	0723	0731	0731		_	0754	_	0754	_	0828	0828	_	-	0853	_	0930
Malvern Link, opp. Co-op Store	0628	0708	0728	0737	0737	0746	0746	0800	_	0802	0814	0836	0836	0840	0846	0900	0922	0937
Malvern Link, Retail Park, Morrisons	_	_	0733	0743	0743	0752	0752	0806	_	0809	0822	0843	0843	0848	0853	0909	0929	0944
Powick, Hospital Lane	0635	0715	0739	0750	0751	0759	0800	0813	_	0817	0830	0850	0850	0855	0900	0916	0936	0951
Lower Wick, Traffic Island	0639	0719	0744	0755	0757	0804	0806	0818	_	0822	0835	0855	0855	0901	0905	0921	0941	0956
Worcester, Bus Station arr	0645	0725	0754	0805	0810	0814	0820	0828	_	0835	0845	0905	0905	0915	0915	0931	0951	1006
Worcester, Bus Station dep	_	0730	0756	0812	0820	0822	0830	0835	0835	0840	0850	0910	0910	0921	0921	0936	0956	1011
Red Hill, Goodman Baylis	_	0738	0805	0823	0831	0833	0841	0846	0846	0851	0901	0921	0921	0932	0932	0947	1007	1022
County Hall	_	0740	0807	0825	0835	0835	0845	0848	0850	0855	0903	0923	0923	0934	0934	0949	1009	1024
Worcs. Royal Hospital, Main Ent.	_	0745	0813	0831	0845	0841	0855	0854	_	0905	0909	0929	0929	0940	0940	0955	1015	1030

# The Malverns - Worcester - Royal Hospital via Gt. Malvern, Malvern Link, Powick, Red Hill and County Hall

### **Mondays to Fridays**

Service Number	44A	44	44A		44	44A	44	44A		44	44A	44	44	44A	44A	44A	44	44
Great Malvern, Graham Road	0939	.—.	1014		_	44	_	14			1444		_	_	1514	1524	-	
Link Top	0941	0954	1016		24	46	54	16		1424	1446	1454	1454	_	1516	1526	1524	1534
Great Malvern, Foley Arms	_	0955	_		25	_	55	_		1425	_	1455	1455	_	_	_	1525	1535
Great Malvern, Church Street	_	0957	_		27	_	57	_		1427	_	1457	1457	_	_	_	1527	1537
Belmont, Dyson Perrins School	0946		1021		1	51	_	21		_	1451	_	-	1520	1521	1531		-
Malvern Link, Railway Station ₹	0950	_	1025		-	55	-	25		_	1455	-		1525	1525	1535		Jr. I <del></del>
Great Malvern, Railway Station ₹	-	0959	_	then	29	_	59	_		1429	_	1459	1459	_		_	1529	1539
Barnards Green, Shopping Parade	_	1003	_	at	33	_	03	_		1433	_	1503	1503 <b>E</b>	_	_	-	1533	1543
Pound Bank, Moat Way	_	1005	_	these mins	35	_	05	_	until	1435	_	1505	1518	_	_	_	1535	1545
Malvern Link, opp. Co-op Store	0952	1012	1027	past	42	57	12	27	unui	1442	1457	1512	1525	1528	1527	1537	1542	1552
Malvern Link, Retail Park, Morrisons	0959	1019	1034	each	49	04	19	34		1449	1504	1519	1532	1534	1534	1544	1549	1559
Powick, Hospital Lane	1006	1026	1041	hour	56	11	26	41		1456	1511	1526	1539	1541	1541	1551	1556	1606
Lower Wick, Traffic Island	1011	1031	1046		01	16	31	46		1501	1516	1531	1544	1546	1546	1556	1601	1611
Worcester, Bus Station arr	1021	1041	1056		11	26	41	56		1511	1526	1541	1554	1556	1556	1606	1611	1622
Worcester, Bus Station dep	1026	1046	1101		16	31	46	01		1516	1536	-	_	1600	1601	1612	1616	1626
Red Hill, Goodman Baylis	1037	1057	1112		27	42	57	12		1527	1547		_	1612	1612	1624	1627	1638
County Hall	1039	1059	1114		29	44	59	14		1529	1549	_	_	1614	1614	1626	1629	1640
Worcs. Royal Hospital, Main Ent.	1045	1105	1120		35	50	05	20		1535	1555	_	_	1620	1620	1632	1635	1647

# The Malverns - Worcester - Royal Hospital via Gt. Malvern, Malvern Link, Powick, Red Hill and County Hall

### Mondays to Fridays

Service Number	44	44	44	44A	44	44A	44	44A	44	44A	44	44	44	44	44	44	44	44
Great Malvern, Graham Road	_		_	1609	_	1644	_	1724	_	1752	_	_	_	_	_	-	-	_
Link Top	-	1549	1549	1611	1617	1646	1657	1726	1732	1754	1802	1840	1900	1923	2023	2123	2220	2335
Great Malvern, Foley Arms	_	1550	1550	_	1618	_	1658	_	1733	_	1803	1841	1901	1924	2024	2124	2221	2336
Great Malvern, Church Street	-	1552	1552	_	1620	_	1700	_	1735	_	1805	1843	1903	1926	2026	2126	2223	2338
Belmont, Dyson Perrins School	-	_	_	1616	_	1651	_	1731	_	1759	_	_	_	_	_	_	_	_
Malvern Link, Railway Station <del>→</del>			_	1620	-	1655	_	1735	_	1802	_	_	_		_	_	2-0	
Great Malvern, Railway Station ₹	_	1554	1554	_	1622	_	1702	_	1737	N	1807	1845	1905	1928	2028	2128	2225	2340
Barnards Green, Shopping Parade	-	1558	1558	_	1627	_	1707	_	1739	_	1809	1847	1907	1930	2030	2130	2227	2342
Pound Bank, Moat Way	-	1600	1600	_	1629	-	1709	_	1741	_	1811	1849	1909	1932	2032	2132	2229	2344
Malvern Link, opp. Co-op Store	-	1607	1607	1622	1637	1657	1717	1737	1749	1804	1818	1856	1916	1938	2038	2138	2235	2350
Malvern Link, Retail Park, Morrisons	-	1614	1614	1629	1644	1704	1724	1744	1756	1811	1824	1900	1920	1941	2041	2141	_	
Powick, Hospital Lane	_	1621	1621	1636	1651	1711	1731	1751	1804	1818	1831	1906	1926	1947	2047	2147	2242	2357
Lower Wick, Traffic Island	_	1626	1626	1641	1656	1716	1736	1756	1809	1823	1835	1911	1931	1951	2051	2151	2246	0001
Worcester, Bus Station arr	-	1636	1637	1653	1708	1728	1748	1806	1819	1833	1843	1920	1940	2000	2100	2200	2254	8000
Worcester, Bus Station dep	1633		1641	1658	1713	1733	1753	_	_	_	_	_	_	_	_	_	_	_
Red Hill, Goodman Baylis	1644		1653	1709	1724	1744	1804	_	_	_	_	_	_	_	_	_	_	_
County Hall	1646	_	1655	1711	1726	1746	1806	_	_	_	_	_	_	_	_	_	_	_
Worcs. Royal Hospital, Main Ent.	1652		1702	1717	1732	1752	1812	_	_	_	_	_	_	_	_	_	_	

# The Malverns - Worcester - Royal Hospital via Gt. Malvern, Malvern Link, Powick, Red Hill and County Hall

### Saturdays

Service Number	44	44	44A	44	44A	44	44A	44	44A	44		44A	44	44A	44		44A	44
Great Malvern, Graham Road	_	_	0828	_	0907	_	0944	_	1014	_		44	_	14	_		1544	_
Link Top	0701	0801	0830	0844	0909	0920	0946	0954	1016	1024		46	54	16	24		1546	1554
Great Malvern, Foley Arms	0702	0802	_	0845	_	0921	_	0955	_	1025		_	55	_	25		_	1555
Great Malvern, Church Street	0704	0804	-	0847	_	0923	_	0957	_	1027		_	57	_	27		_	1557
Belmont, Dyson Perrins School	_	_	0834	_	0914	_	0951	_	1021	_		51	_	21	_		1551	_
Malvern Link, Railway Station ₹	-	_	0838	_	0918	_	0955		1025	_		55	_	25	_		1555	_
Great Malvern, Railway Station ₹	0706	0806		0849	_	0925	_	0959	_	1029	then	_	59	_	29		_	1559
Barnards Green, Shopping Parade	0708	8080	S <del></del>	0852	_	0929	_	1003	_	1033	at	_	03		33		_	1603
Pound Bank, Moat Way	0710	0810	_	0854	_	0931		1005	_	1035	these	_	05	_	35	until	_	1605
Malvern Link, opp. Co-op Store	0715	0815	0840	0900	0920	0938	0957	1012	1027	1042	past	57	12	27	42	unun	1557	1612
Malvern Link, Retail Park, Morrisons	0720	0820	0845	0905	0925	0943	1003	1019	1034	1049	each	04	19	34	49		1604	1619
Powick, Hospital Lane	0727	0827	0852	0912	0932	0950	1010	1026	1041	1056	hour	11	26	41	56		1611	1626
Lower Wick, Traffic Island	0732	0832	0857	0917	0937	0955	1015	1031	1046	1101		16	31	46	01		1616	1631
Worcester, Bus Station arr	0740	0840	0905	0925	0945	1005	1025	1041	1056	1111		26	41	56	11		1626	1641
Worcester, Bus Station dep	0745	0845	_	0930	_	1010	_	1046	_	1116		-	46	_	16		_	1646
Red Hill, Goodman Baylis	0755	0855	_	0941	_	1021	_	1057	_	1127		_	57	_	27		-	1657
County Hall	0757	0857	_	0943	_	1023	_	1059	_	1129		_	59	_	29		y	1659
Worcs. Royal Hospital, Main Ent.	0803	0903	_	0949	_	1029	_	1105	-	1135		_	05	_	35		_	1705

### The Malverns - Worcester - Royal Hospital

via Gt. Malvern, Malvern Link, Powick, Red Hill and County Hall

Service Numb	er <b>44A</b>	44	44A	44	44A	44	44	44	44	44	44	44	44	44
Great Malvern, Graham Road	1614	_	1644	_	1714	_	_	-	_	_		_	· · ·	_
Link Top	1616	1624	1646	1654	1716	1724	1753	1823	1853	1923	2023	2123	2220	2335
Great Malvern, Foley Arms	_	1625	_	1655	_	1725	1754	1824	1854	1924	2024	2124	2221	2336
Great Malvern, Church Street	_	1627	_	1657	_	1727	1756	1826	1856	1926	2026	2126	2223	2338
Belmont, Dyson Perrins School	1621	_	1651	_	1721	_	_	_	_	_	_			_
Malvern Link, Railway Station ₹	1625	_	1655	_	1725	_	_	_	_	_		-	_	_
Great Malvern, Railway Station ₹	_	1629	_	1659	_	1729	1758	1828	1858	1928	2028	2128	2225	2340
Barnards Green, Shopping Parade	_	1633	_	1703	_	1733	1800	1830	1900	1930	2030	2130	2227	2342
Pound Bank, Moat Way	_	1635	_	1705	_	1735	1802	1832	1902	1932	2032	2132	2229	2344
Malvern Link, opp. Co-op Store	1627	1642	1657	1712	1727	1742	1808	1838	1908	1938	2038	2138	2235	2350
Malvern Link, Retail Park, Morrisons	1634	1649	1701	1717	1732	1747	1811	1841	1911	1941	2041	2141	_	_
Powick, Hospital Lane	1641	1656	_	1724	1739	1754	1817	1847	1917	1947	2047	2147	2242	2357
Lower Wick, Traffic Island	1646	1701	_	1729	1744	1759	1821	1851	1921	1951	2051	2151	2246	0001
Worcester, Bus Station	rr 1656	1711	_	1738	1753	1808	1830	1900	1930	2000	2100	2200	2254	8000
Worcester, Bus Station de	ep —	1726	_	_	1800	_	_	_	_	_	-	_	_	_
Red Hill, Goodman Baylis	»—-	1737	_	_	1810	_	_	_	_	_	_	_	_	_
County Hall	_	1739	_	_	1812	_	_	_	-	_	_	_	_	-
Worcs. Royal Hospital, Main Ent.	_	1745	_	_	1818	_	_	_	_	_	_	-		_

# 44 44B

### British Camp - The Malverns - Worcester

via Malvern Wells, Gt. Malvern, Malvern Link and Powick

### Summer Sundays and Public Holidays (Easter Sunday until last Sunday in October)

Service Number	44	44B	44B		44B	44B	44B	44
Malvern Wells, Upper Welland Turn	_	0951	1051		1551	1651	1745	_
British Camp, Malvern Hills Hotel	_	0956	1056		1556	1656	1750	_
Wyche Cutting	_	1001	1101		1601	1701	1755	_
Link Top	0913	_	_		_	_	_	1843
Great Malvern, Foley Arms	0915	_	_	then	_	_	_	1845
Great Malvern, Church Street	0916	1007	1107	every	1607	1707	1801	1846
Great Malvern, Railway Station ₹	0918	1009	1109	60	1609	1709	1803	1848
Barnards Green, Shopping Parade	0921	1012	1112	00	1612	1712	1806	1851
Pound Bank, Moat Way	0924	1016	1116	mins	1616	1716	1809	1854
Malvern Link, opp. Co-op Store	0929	1022	1122	until	1622	1722	1814	1859
Malvern Link, Retail Park, Morrisons	0932	1025	1125		1625	_	_	_
Powick, Hospital Lane	0937	1030	1130		1630	1728	1820	1905
Lower Wick, Traffic Island	0941	1034	1134		1634	1732	1824	1909
Worcester, Bus Station	0948	1041	1141		1641	1739	1831	1916

# The Malverns - Worcester - Royal Hospital via Gt. Malvern, Malvern Link, Powick, Red Hill and County Hall

### Notes for pages 38 to 49

CDO Operates only when required to carry peak loadings from Sixth Form College. Subject to withdrawal at periods of low demand

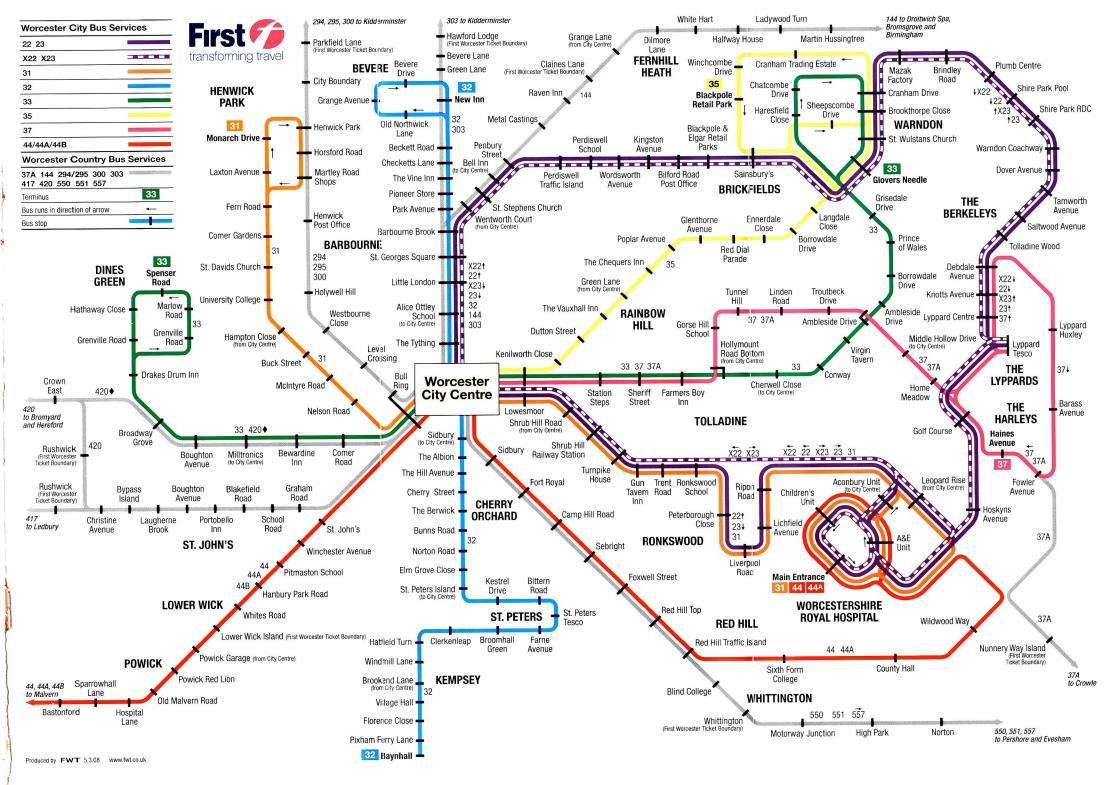
- A Operates via Chase High School at 0832
- B Operates via Chase High School at 1511
- C Starts from Worcester Sixth Form College at 1612
- D Operates via Chase High School at 0825
- E Operates via Chase High School at 1510
- This journey continues as a Service 44 to Barnards Green, Pound Bank and Malvern Link.
- This journey continues as a Service 44A to Belmont and Malvern Link.

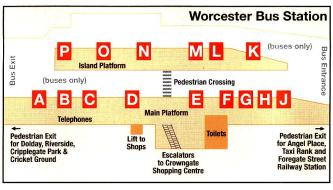
GREEN shaded journeys run on School or College days only

YELLOW shaded journeys run School and College Holidays only

Additional Journey on Wednesdays when College is open - Service 44 - 1240 Worcester Sixth Form College to Worcester Bus Station







Service 22	<b>Destination</b> Warndon Villages via Perdiswell	Bay M	Service 37	<b>Destination</b> Warndon Villages via Tunnel Hill	Bay
X22	Warndon Villages via Perdiswell	M	<b>37</b> 2	Bradley Green/Droitwich	D
23	Warndon Villages via Hospital	E	44 44A	Great Malvern	Н
X23	Warndon Villages via Hospital	N	44B	dieat Walvern	
31	Henwick Park	Α	44 44A	Royal Hospital via County Hall	F
31	Royal Hospital	E	144	Birmingham	J
32	Baynhall via St. Peter's	N	294 295	Kidderminster	Р
32	Ombersley Road	G	300 303	The destriction	
33	Dines Green	В	417	Ledbury	0
33	Warndon via Tolladine	D	420	Hereford	0
35	Blackpole via Brickfields	C	550 551	Evesham	L
			557	Pershore	L

Information correct at time of print, however the departure stands in the bus station may change during the lifetime of this booklet

Get out & about this Summer by bus!



# furtherinformation

### timetable enquiries

### Traveline **0871 200 22 33**

For bus timetable information

(Calls from landlines cost 10p per minute plus network extras)

### www.traveline.info

For general travel information nationwide

### customer services

0800 587 7381

For general enquiries and information on bus fares, tickets and current travel offers. Monday to Friday, 0900 to 1600

### lost property

(01905) 24421

For lost property enquiries

### National Rail enquiries

08457 48 49 50

For rail timetable and fares information

www.firstgroup.com

### your comments

f you have any suggestions or comments about our bus services please write to:

Customer Services

PO Box 8324

